

PLANNING COMMITTEE ADDENDUM 2 Presentation – Item A BH2018/03633

10.30AM, MONDAY, 21 MARCH 2022 COUNCILCHAMBER, HOVE TOWN HALL

Agendas and minutes are published on the council's website <u>www.brighton-hove.gov.uk</u>. Agendas are available to view five working days prior to the meeting date.

Electronic agendas can also be accessed through our meetings app available through <u>ModernGov:</u> <u>iOS/Windows/Android</u>

This agenda and all accompanying reports are printed on recycled paper

ADDENDUM

IIEM		Page
Α	BH2018/03633 - Land at King George VI Avenue (Toad's Hole Valley), Hove - Outline Application Some Matters Reserved	1 - 80

Toad's Hole Valley, Land At King George VI Avenue BH2018/03633



Application Description

Outline Planning Permission for the following in principle:

- Up to 880 dwellings including 40% affordable (352 units), 30 custom/self-build plots
- 5ha of land for a 6-form entry secondary school for up to 900 pupils including community sports facilities
- 3.5ha land for office/research/light industry employment uses to accommodate 25,000m2 of floorspace
- A neighbourhood centre including 790m2 retail outlets, a 750m2 doctors' surgery for 3GPs and 555m2 community building
- Open space totalling 5.8 ha including landscaping, ecological buffers, open space and amenity areas. 0.58ha public food growing space and 2 children's play spaces.
- Enhancements and alterations to the 8.5ha Site of Nature Conservation Interest

'Un-reserved' (ie full and detailed) planning permission for 3 main vehicular accesses onto King George VI Avenue with associated highway alterations.



Application site in wider context

Toad's Hole Valley





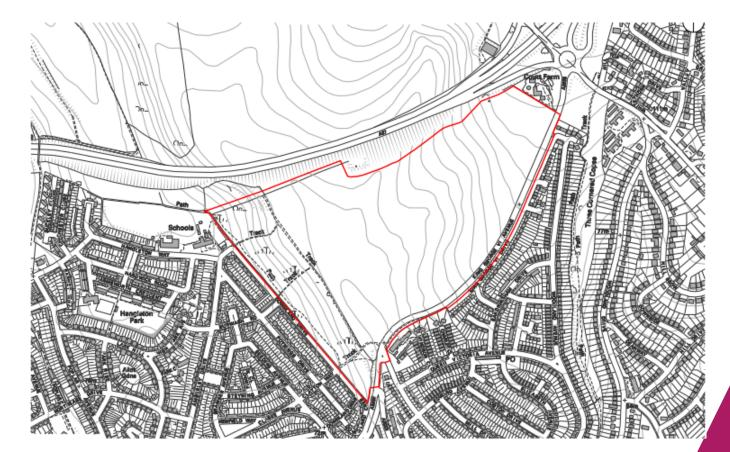
ယ

Application site in wider context





Existing Location Plan





1018-050-P1

Aerial photo(s) of site





ത

3D Aerial photo of site





_

Aerial image of site (in SPD15)





 \sim

Aerial image of site looking north/east





Aerial image of site looking south/west





Image of site (from SDNP) footpath north of Hangleton bridge





Image of site (from SDNP) Devils Dyke Rd





Image of site from SDNP (Devils Dyke Rd)





Image of site from A27 looking south/east





Image of site from Downland Drive (junction Burwash Rd) looking east





Views from Downland Drive







View east within site











28

View from Goldstone Crescent





Views along KGVI Ave







Views along KGVI Ave







N

Images of site (from KGVI Ave)







Views along KGVI Ave







Images of N/E of site (looking N/E towards Court Farm) along KGVI Ave





Views along top of KGVI Ave (incl Court Farm)







View of northern A27 dumbbell roundabout







View of southern dumbbell roundabout





Main documents submitted

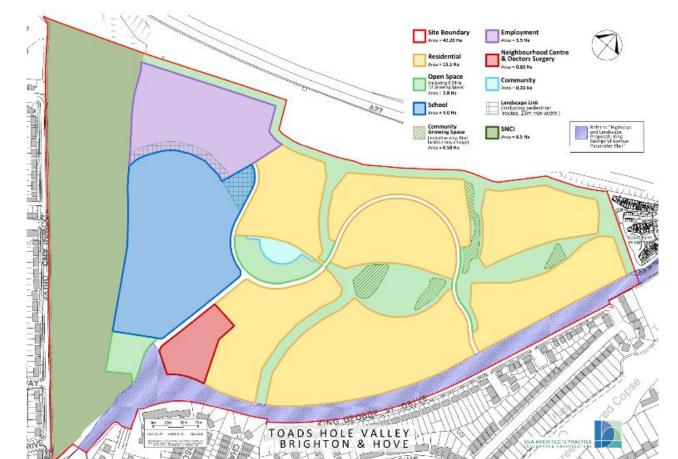
- Environmental Statement under the Environmental Impact Assessment Regulations (2107)
- An illustrative masterplan & other indicative drawings
- A set of Parameter Plans (Land Use, Density, Building Heights, Phasing, Transport and Key Infrastructure, Landscape and Ecology, Highways & Landscape Proposals King George VI Avenue, Acoustics)
- A set of highway drawings







Land Use Parameter Plan





ω

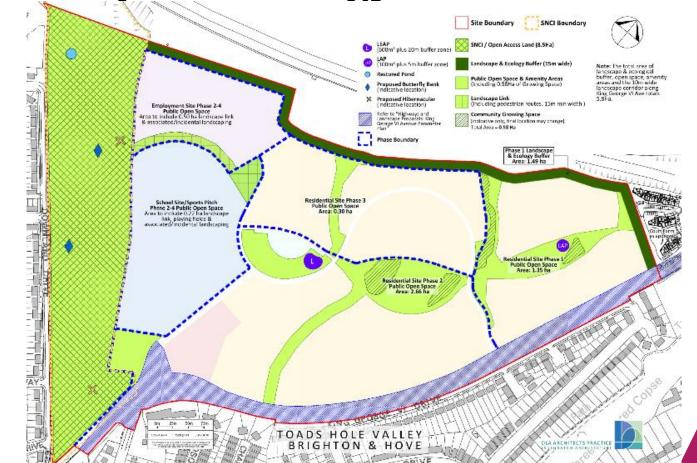
Transport & Key Infrastructure Parameter Plan





 $\frac{3}{2}$

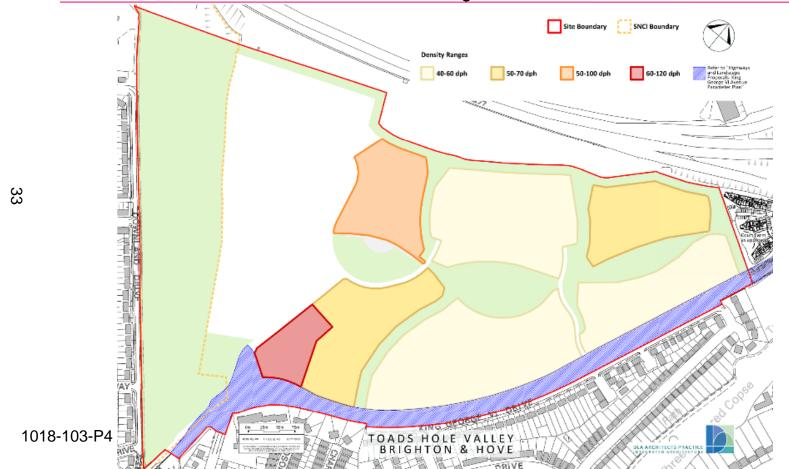
Landscape & Ecology Parameter Plan





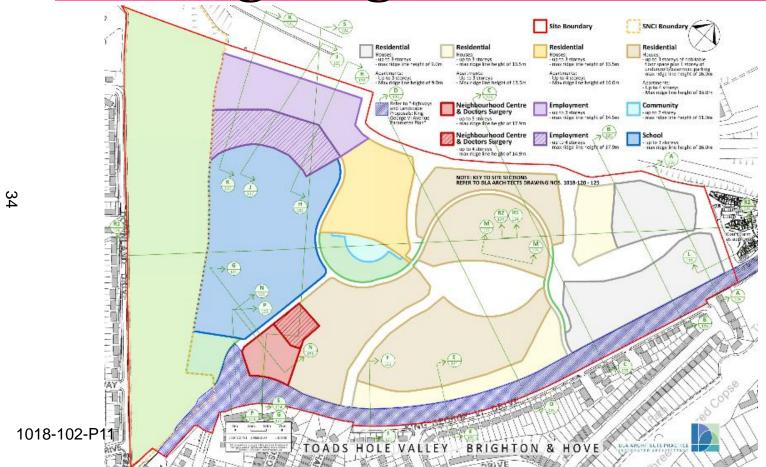
1018-106-P9

Residential Density Parameter Plan





Building Heights Parameter Plan





Acoustic Parameter Plan – Oct 21





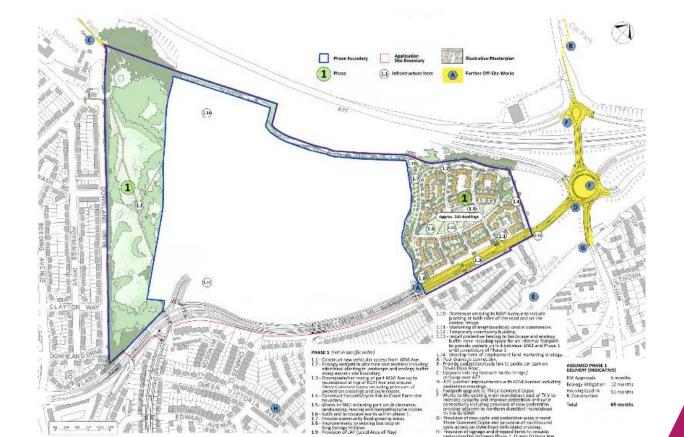
Highways and Landscape Proposals KGVI Parameter Plan





02-346-142

Phasing Parameter Plan Phase 1 (incl circa 210 dwellings)





ယု

Phasing Parameter Plan Phase 2 (incl circa 402 dwellings)





1018-202-P11

Phasing Parameter Plan Phase 3 (incl circa 268 dwellings)



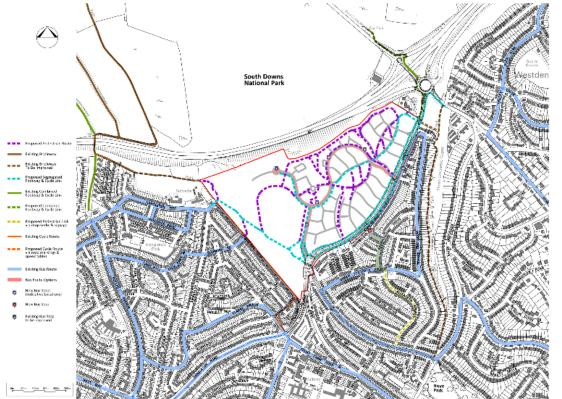






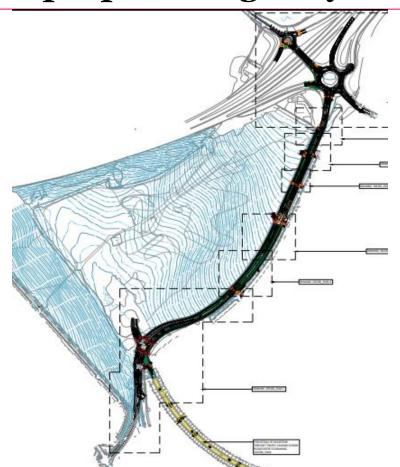
Sustainable Transport

Connectivity Plan



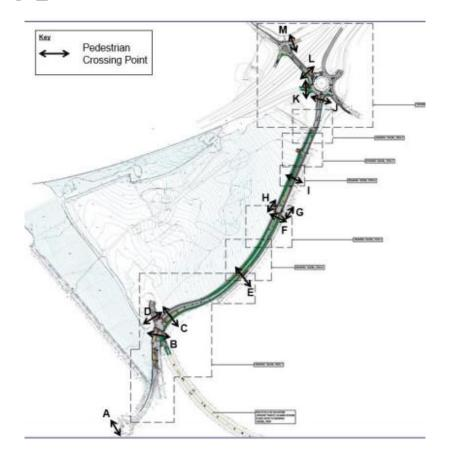


Outline of main proposed highway works



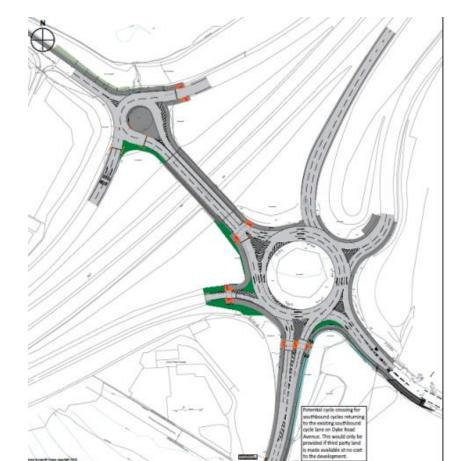


Highway works proposed – KGVI Ave pedestrian crossing points



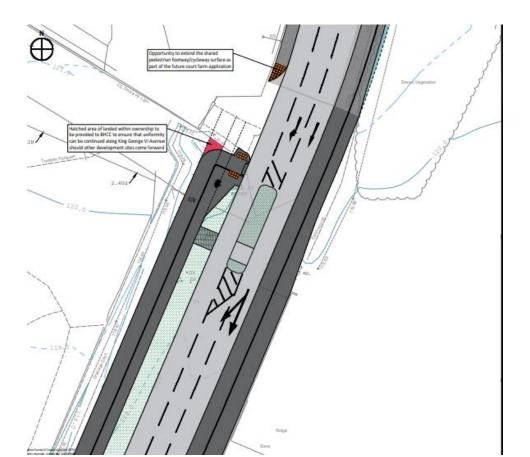


Proposed highway works to A27 dumbbell roundabouts



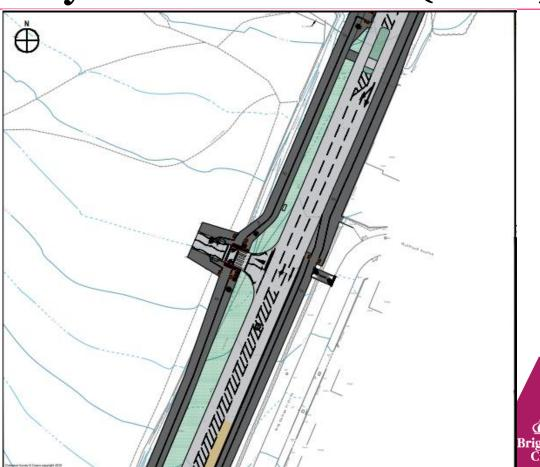


Proposed highway works- KGVI Ave (top) incl dormice crossing



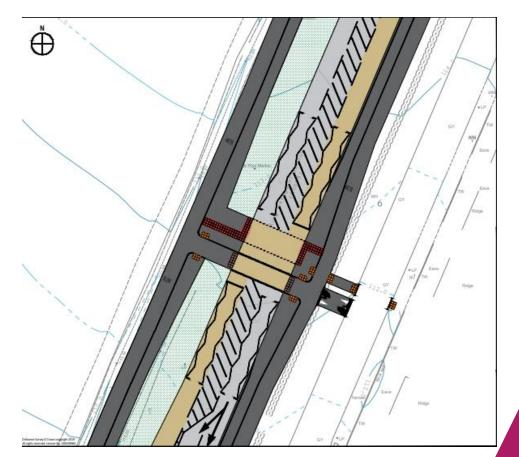


Proposed highway works KGVI Ave (mid 1)



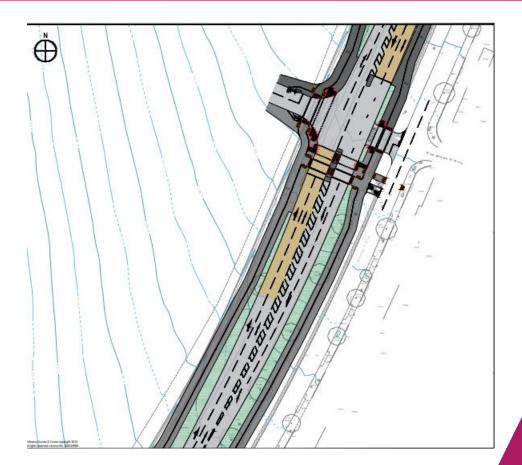


Proposed highway works KGVI Ave (mid 2)



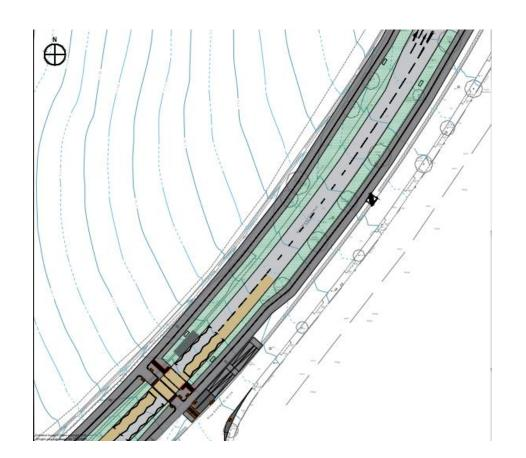


Proposed highway works KGVI Ave (mid 3)



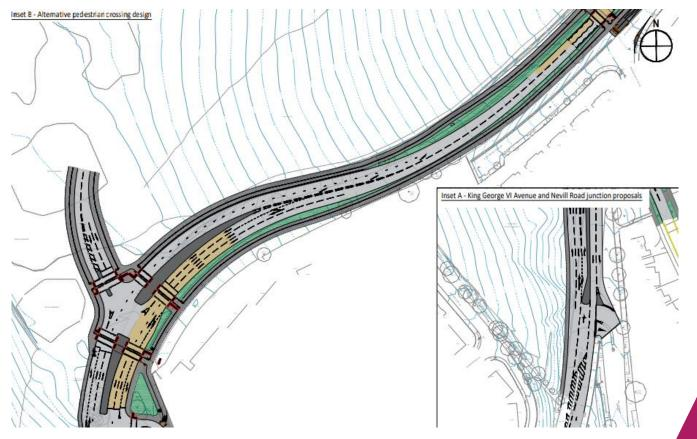


Proposed highway works KGVI Ave (mid 4)





Proposed highway works KGVI Ave





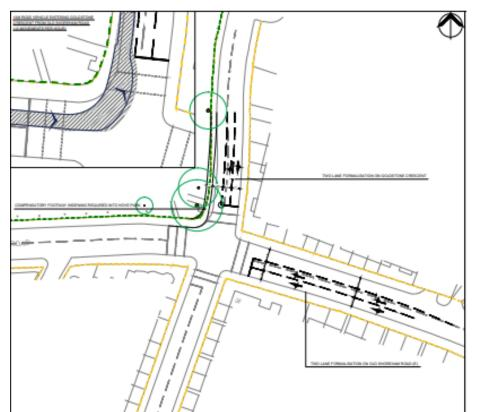
Highway works proposed (main access) opposite Goldstone Crescent





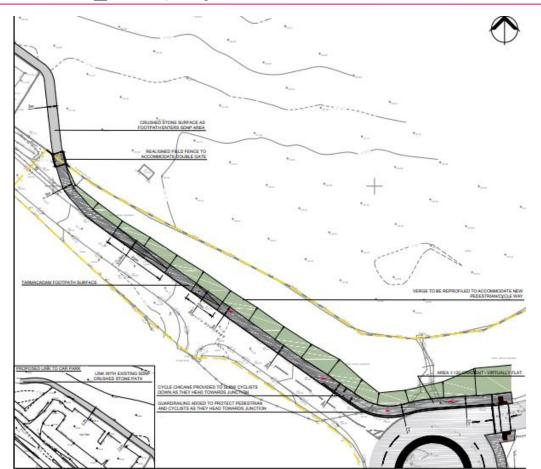


Old Shoreham Road, Goldstone Crescent, Fonthill Road Junction works (illustrative only)



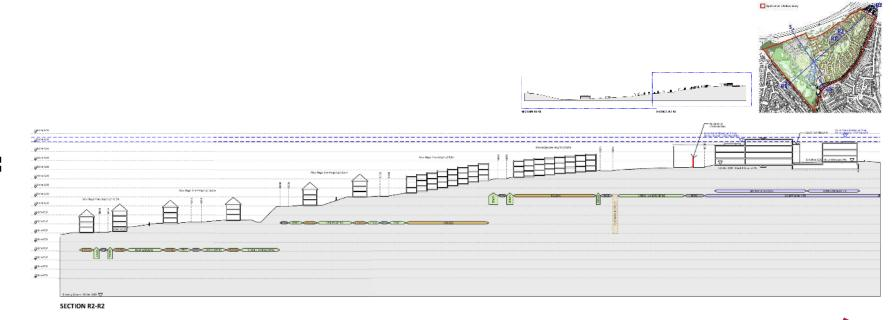


Illustrative ped/cycle SDNP link (N/E)



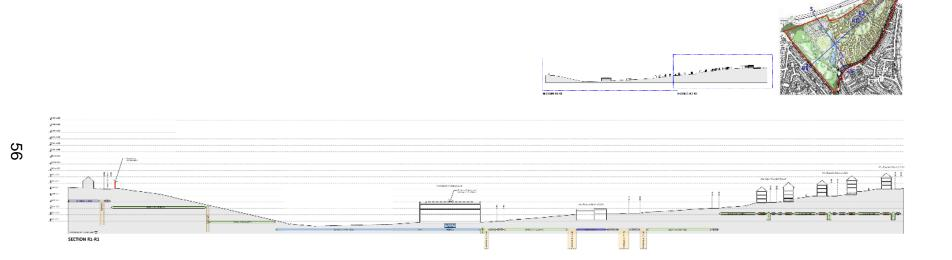


Indicative Site Sections R2-R2 (incl approved scheme Court Farm)





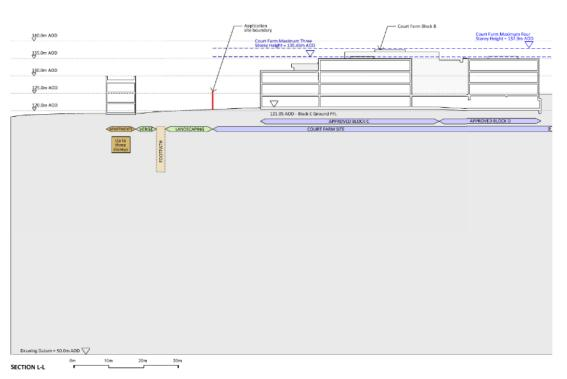
Indicative Site Sections R1-R1





Applicator Statistics only

Indicative Site Sections L-L (showing previous Court Farm approval)







Indicative Extended Site Sections AA (showing approved Court Farm scheme in blue)

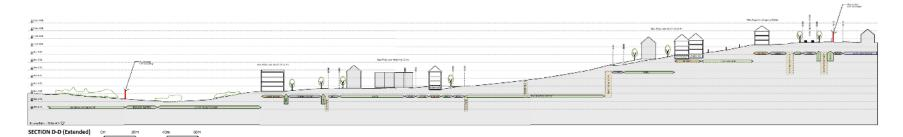






Key indicative site sections (DD)





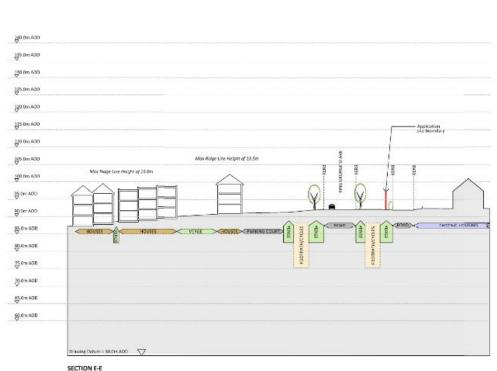


Key Indicative Site Sections CC





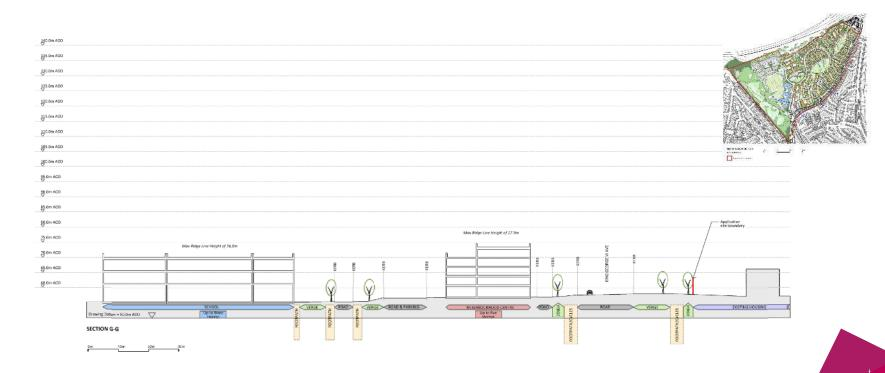
Indicative Site Sections KGVI Ave



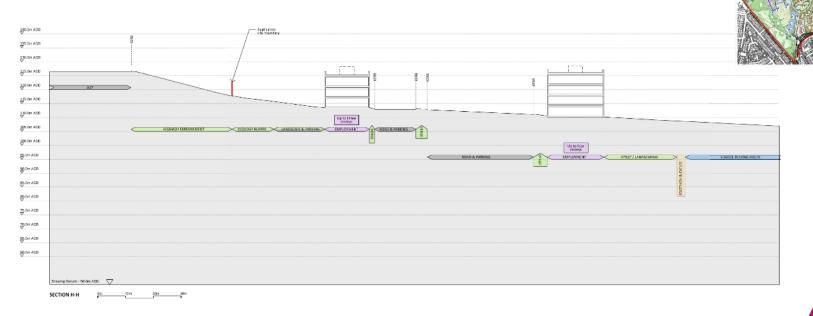




Indicative Site Sections KGVI Ave



Indicative Site Sections Employment Area



Indicative Site Sections S-S









Wireline VP19





Wireline VP12



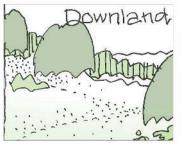






Illustrative Landscape Proposals -Restored Downland





"Restored Downland"

calcareous chalk grassland.

Restore and enhance the existing SNCI through retaining the eastern and western fringe vegetation, as well as the denser and established vegetation to the north, and otherwise clearing areas of scrub to develop new

Provide for enhanced but controlled public access (segregated pedestrian/cycle route including connecting with the National Cycle Regional Route 82 and potentially diverting it in the future) between the THV and Hangleton communities through the Open Access Land, as well as links to West Blatchington and Hangleton Schools and the South Downs. These routes would be ramped, angled across the steep slope at a maximum of 1:12 with landings at 20m. although more generally at 1:20 gradients. Retain and enhance the regenerating downland scrub along the site's northern boundary through new planting to promote continual vegetation cover and a wildlife corridor. Provide for new pedestrian links along the northern




















Illustrative Landscape Proposals -Terraced Slopes and Park











- The north-south aligned landscape corridors between the development areas and the semi-circular 'Central Park' would follow the contours and would be steeply sloped as a matter of necessity.
- The landscape corridors would be terraced open spaces. through which pedestrian routes (separate to the streets) would run. They would be planted in the character of the scarp slope of the downs with a mix of grassland, including tussocky grassland, downland scrub and indigenous trees and will also include community orchards and edible
- The Central Park would also be terraced and would be crossed east-west by the principal spine route through the scheme (segregated pedestrian/cycles) and north-south by the pedestrian routes linking to the landscape corridors. This open space would offer long views out to the south-west and would be landscaped to promote this
- These areas would provide space for medium-scale play if appropriate, i.e. one LEAP.









Illustrative Landscape Proposals -Hill Top Clumps



























Illustrative Landscape Proposals -King George VI Avenue


















King George VI Avenue
King George VI Avenue would be changed
to become a two-lane single camageway,
30mph restricted, serving circetty a series
of new turnings into the proposed residential







7

Illustrative sketch image (KGVI Ave)





Illustrative images (neighbourhood centre & employment site)









Key Application Considerations

- **Principle** of developing the site
- Mix, type and amount of land uses and compliance with Policy DA7, incl % housing mix/affordable, employment, school, community, sport and other supporting uses
- Impact to ecology (incl protected species) & landscape in terms of mitigation/enhancement
- **Transport** impacts (safety, traffic generation, appropriate mitigation, promotion of sustainable modes, linkages to other areas, compliance with DA7 and SPD15)
- Whether illustrative designs, density, layouts and heights broadly policy compliant, and impacts to wider landscape setting incl of SDNP and heritage assets
- Incorporation of sufficient public open space, incl play & food growing areas
- Impact to amenity
- Whether proposal are sustainable, are an 'exemplar' and incorporate SUDs
- Incorporation of sufficient supporting infrastructure for new population incl delivery in phased timely way, via conditions/S106
- Robustness of assessment within Environmental Statement

- Highway works (incl downgrading of KGVI Ave incl crossings, narrowing, reduced speed limit, cycle/ped links; dumbbell roundabout works; junction works)
- Sustainable transport measures (incleycle/pedestrian links incl to SDNP and 3CC; £2.1 million for bus service enhancement; bus stop upgrades; travel plans; £50,000 for city bike hire docks; Goldstone Crescent traffic calming)

- On and off-site ecological mitigation, enhancement and maintenance incl of SNCI (incl transfer to council), dormice crossing
- 40% affordable housing (352 units) incl wheelchair units
- 30 custom/self-build plots incl affordable
- Clearance and servicing of employment land; marketing strategy and direct provision if interest

S106 table (Draft Head of Terms) continued

- Two areas of childrens play and informal play and exercise scheme
- Food growing areas orchard and allotments (0.58ha)
- Sports provision (in school or fallback MUGA and 3G pitch)
- Community centre incl hall for sport
- Health facility (for 3 GPs)
- Neighbourhood centre provision of retail units
- Contribution towards Local Employment Scheme/20% local labour
- Public art component
- Monitoring fees
- See Appendix in report for full summary



- Principle of development accepted Policy DA7 allocation
- Policy-compliant scheme: mix, type and amount of land uses all meet minimum requirements in DA7 incl 40% affordable. Policy DA7 requires only a *minimum* of 700 residential units & 880 proposed welcomed make effective use of site and help city's housing land supply position which must be given significant planning weight (NPPF). Appropriate supporting uses incl community uses included.
- <u>Ecology/protected species appropriately mitigated/enhanced on and off-site</u>: County Ecologist and Natural England no objection. Detail at RM stage.
- Transport impacts appear broadly DA7 and SPD15 complaint, and comprehensive package of sustainable transport links/measures are included. Until audit of traffic modelling and Road Safety Audit are complete cannot, however, conclude proposals would not cause severe highway impact or that designs are safe. National Highways object on these grounds also.

Conclusion and Planning Balance (continued)

- Illustrative designs/density/layout/heights are policy compliant. Design Panel &
 County Landscape Architect raises no objection. No adverse impact to setting of
 SDNP or heritage assets and SDNPA raise no objection. Detail can be controlled at
 RM stage. Design Code recommended.
- Proposals contain substantial open space incl play, sport and food growing
- <u>Impact to amenity acceptable</u> in principle subject to mitigation (if transport case proven with regard to traffic/air quality)
- <u>Proposals are sustainable</u>. Sustainability Officer confirms the proposals go beyond current standards and are a sustainability exemplar, SUDs included.
- <u>Indicative phasing acceptable</u>, infrastructure would be delivered in timely way (note draft S106/conditions in report Appendix)
- Notwithstanding the many policy-compliant benefits above, and the significant weight that must given to housing delivery, approval cannot be recommended until the transport assessment is complete.